

SERVICE AND DRIVEWAY LOCATIONS ARE APPROXIMATE. ANY CHANGES WILL BE AT THE PURCHASERS EXPENSE. PURCHASER:

PURCHASER: DATE:

DISCLAIMER:

Please note that this site plan is intended for visual purposes only, additional survey work will be required prior to commencing any design or construction on the site.

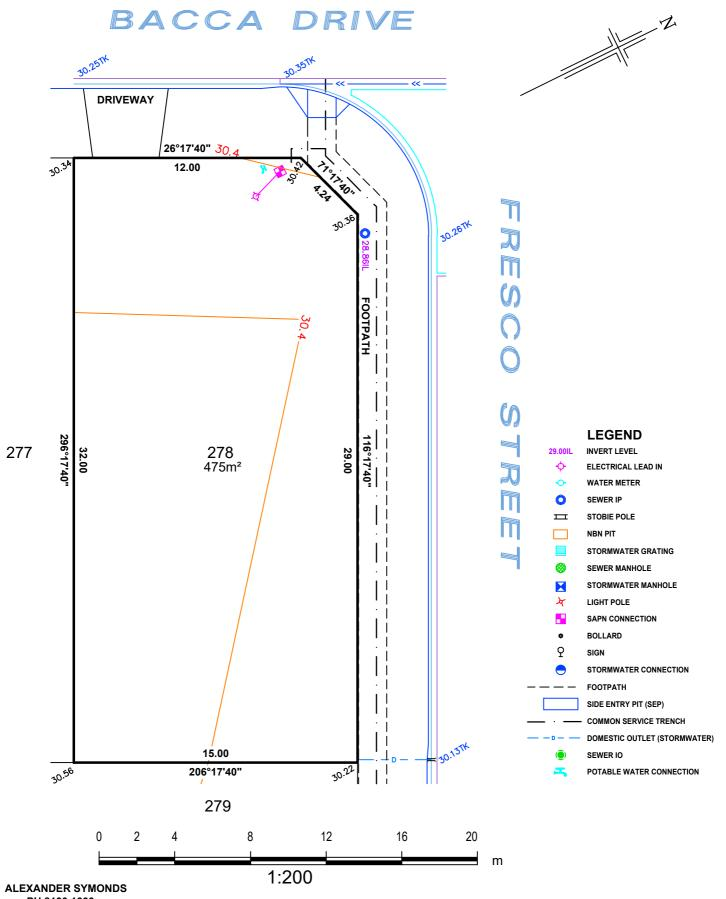
ALLOTMENT 278 in DEV. NO. 292/D029/20/001

in the area named

ANGLE VALE

CT ---/---

PRELIMINARY



SERVICE AND DRIVEWAY LOCATIONS ARE APPROXIMATE. ANY CHANGES WILL BE AT THE PURCHASERS EXPENSE. PURCHASER:

PURCHASER:_____ DATE:_____

DISCLAIMER:

Please note that this site plan is intended for visual purposes only, additional survey work will be required prior to commencing any design or construction on the site.

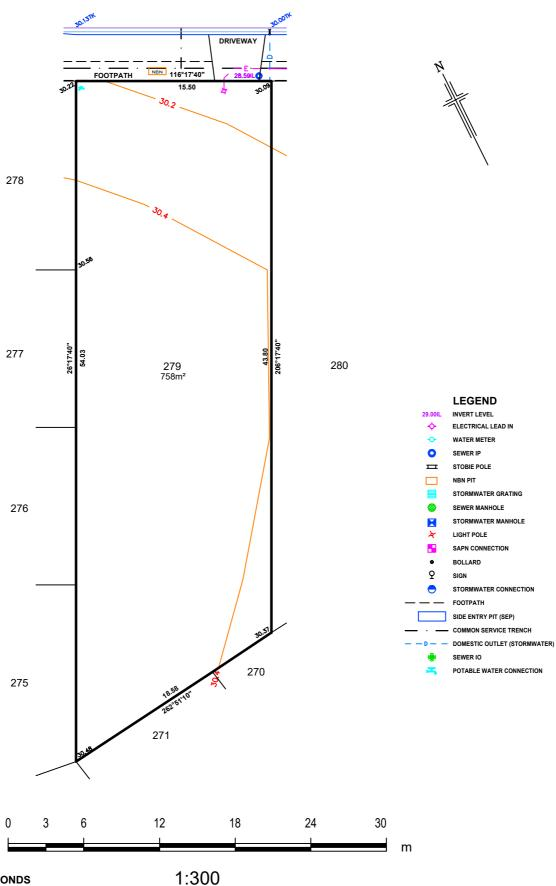
ALLOTMENT 279 in DEV. NO. 292/D029/20/001

in the area named

ANGLE VALE

CT ---/----

FRESCO STREET PRELIMINARY



SERVICE AND DRIVEWAY LOCATIONS
ARE APPROXIMATE. ANY CHANGES WILL
BE AT THE PURCHASERS EXPENSE.
PURCHASER:
PURCHASER:

DISCLAIMER:

Please note that this site plan is intended for visual purposes only, additional survey work will be required prior to commencing any design or construction on the site.

ALLOTMENT 280 in DEV. NO. 292/D029/20/001

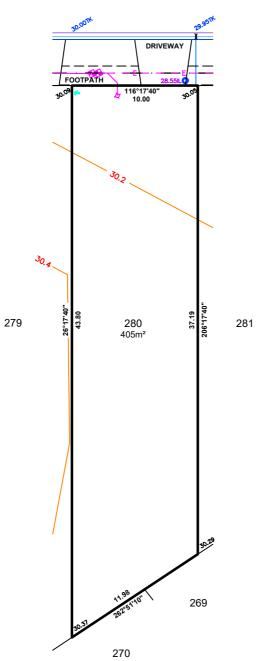
in the area named

ANGLE VALE

CT ---/----

PRELIMINARY

FRESCO STREET





LEGEND

INVERT LEVEL ELECTRICAL LEAD IN WATER METER 0 SEWER IP \blacksquare STOBIE POLE STORMWATER GRATING SEWER MANHOLE X STORMWATER MANHOLE LIGHT POLE BOLLARD SIGN STORMWATER CONNECTION FOOTPATH SIDE ENTRY PIT (SEP) - COMMON SERVICE TRENCH - DOMESTIC OUTLET (STORMWATER) SEWER IO POTABLE WATER CONNECTION



SERVICE AND DRIVEWAY LOCATIONS ARE APPROXIMATE. ANY CHANGES WILL BE AT THE PURCHASERS EXPENSE. PURCHASER:

PURCHASER:____

DISCLAIMER:

Please note that this site plan is intended for visual purposes only, additional survey work will be required prior to commencing any design or construction on the site.

ALLOTMENT 281 in DEV. NO. 292/D029/20/001

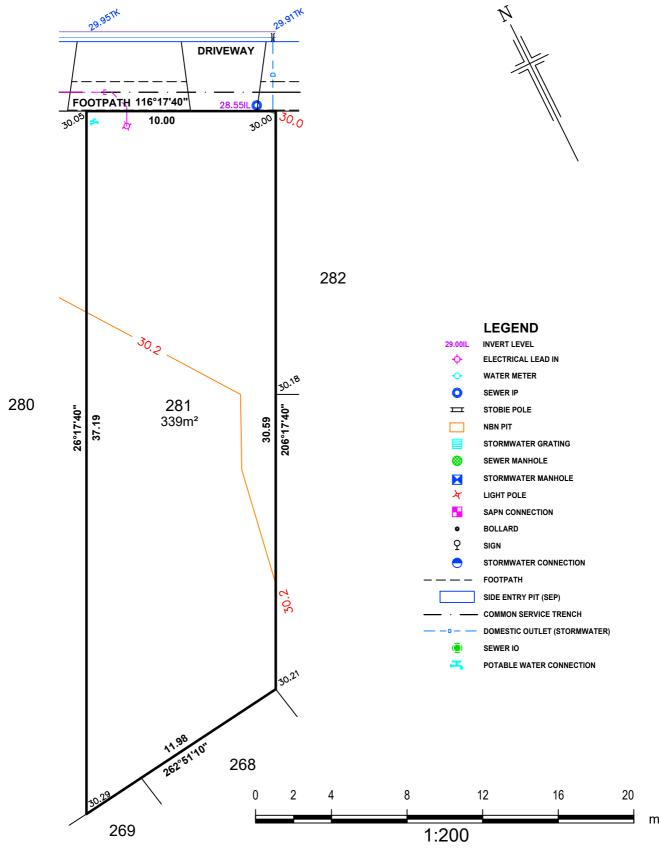
in the area named

ANGLE VALE

CT ---/----

PRELIMINARY

FRESCO STREET



ALEXANDER SYMONDS PH 8130 1666

DISCLAIMER: DATA SHOWN HEREON IS DESIGN INFORMATION AND SHOULD BE CONFIRMED ORIGINAL SHEET SIZE A4

ALLOTMENT 285 in DEV. NO. 292/D029/20/001 SERVICE AND DRIVEWAY LOCATIONS ARE APPROXIMATE. ANY CHANGES WILL BE AT THE PURCHASERS EXPENSE. DISCLAIMER: in the area named Please note that this site plan is intended for visual purposes only, additional survey work will be required prior to commencing any design or **ANGLE VALE** PURCHASER: PURCHASER: CT ---/---construction on the site. 292 **PRELIMINARY** 30.5A 116°17'40' 15.00₃₀ 30.29 30.³⁶ 293 30.²⁶ 30.2 26°17'40" 32.00 286 285 284 30.1ª 480m² **LEGEND** INVERT LEVEL ELECTRICAL LEAD IN WATER METER 0 SEWER IP STOBIE POLE 283 **NBN PIT** STORMWATER GRATING SEWER MANHOLE STORMWATER MANHOLE ٥٠^٠٥٠ 30.0¹ LIGHT POLE 15.00 SAPN CONNECTION 296°17'40" 28.61ILC BOLLARD Q STORMWATER CONNECTION **DRIVEWAY** FOOTPATH 29.99TK 29.92TK SIDE ENTRY PIT (SEP) COMMON SERVICE TRENCH DOMESTIC OUTLET (STORMWATER) SEWER IO POTABLE WATER CONNECTION 20 2 8 12 16 m 1:200 **ALEXANDER SYMONDS**

DISCLAIMER: DATA SHOWN HEREON IS DESIGN INFORMATION AND SHOULD BE CONFIRMED

ORIGINAL SHEET SIZE A4

PH 8130 1666

IMPORTANT SERVICE AND DRIVEWAY LOCATIONS ARE APPROXIMATE. ANY CHANGES WILL BE AT THE PURCHASERS EXPENSE.

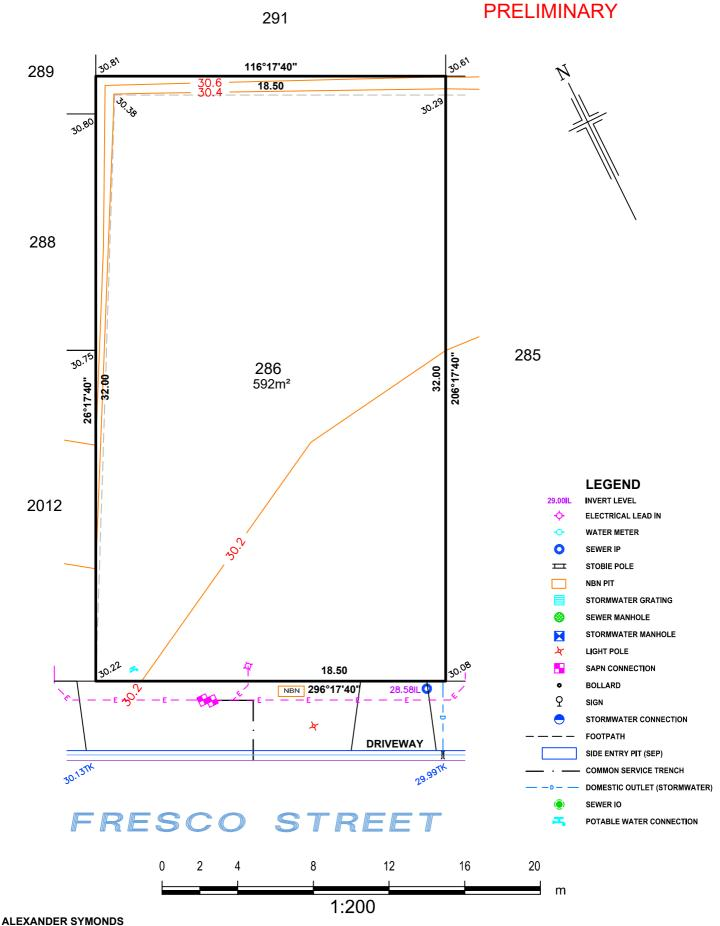
DISCLAIMER:

Please note that this site plan is intended for visual purposes only, additional survey work will be required prior to commencing any design or construction on the site.

ALLOTMENT 286 in DEV. NO. 292/D029/20/001 in the area named

ANGLE VALE

CT ---/----



SERVICE AND DRIVEWAY LOCATIONS
ARE APPROXIMATE. ANY CHANGES WILL
BE AT THE PURCHASERS EXPENSE.
PURCHASER:
PURCHASER:

DATE:_

DISCLAIMER:

Please note that this site plan is intended for visual purposes only, additional survey work will be required prior to commencing any design or construction on the site.

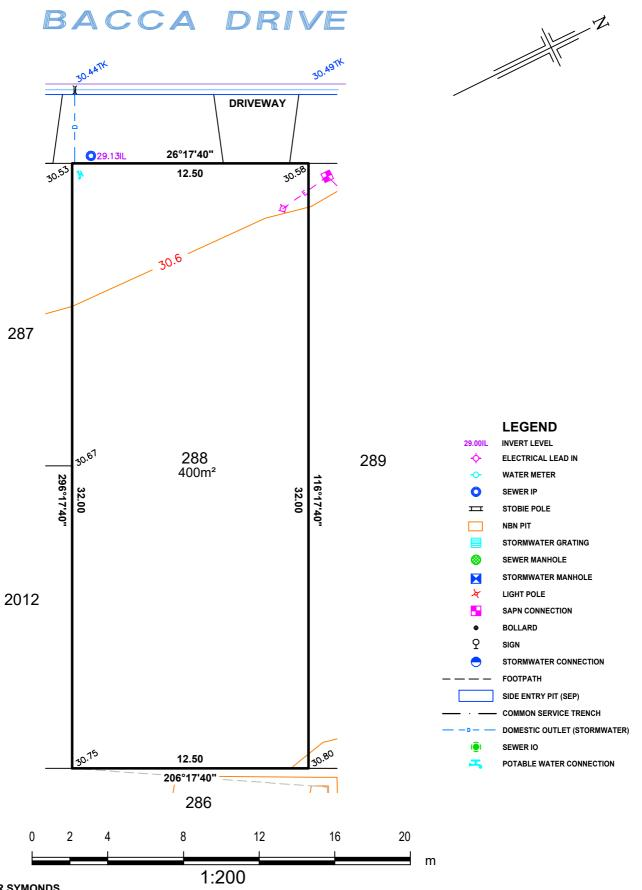
ALLOTMENT 288 in DEV. NO. 292/D029/20/001

in the area named

ANGLE VALE

CT ---/---

PRELIMINARY



SERVICE AND DRIVEWAY LOCATIONS ARE APPROXIMATE. ANY CHANGES WILL BE AT THE PURCHASERS EXPENSE. PURCHASER:

PURCHASER:______DATE:_____

DISCLAIMER:

Please note that this site plan is intended for visual purposes only, additional survey work will be required prior to commencing any design or construction on the site.

ALLOTMENT 289 in DEV. NO. 292/D029/20/001

in the area named

ANGLE VALE

PRELIMINARY

